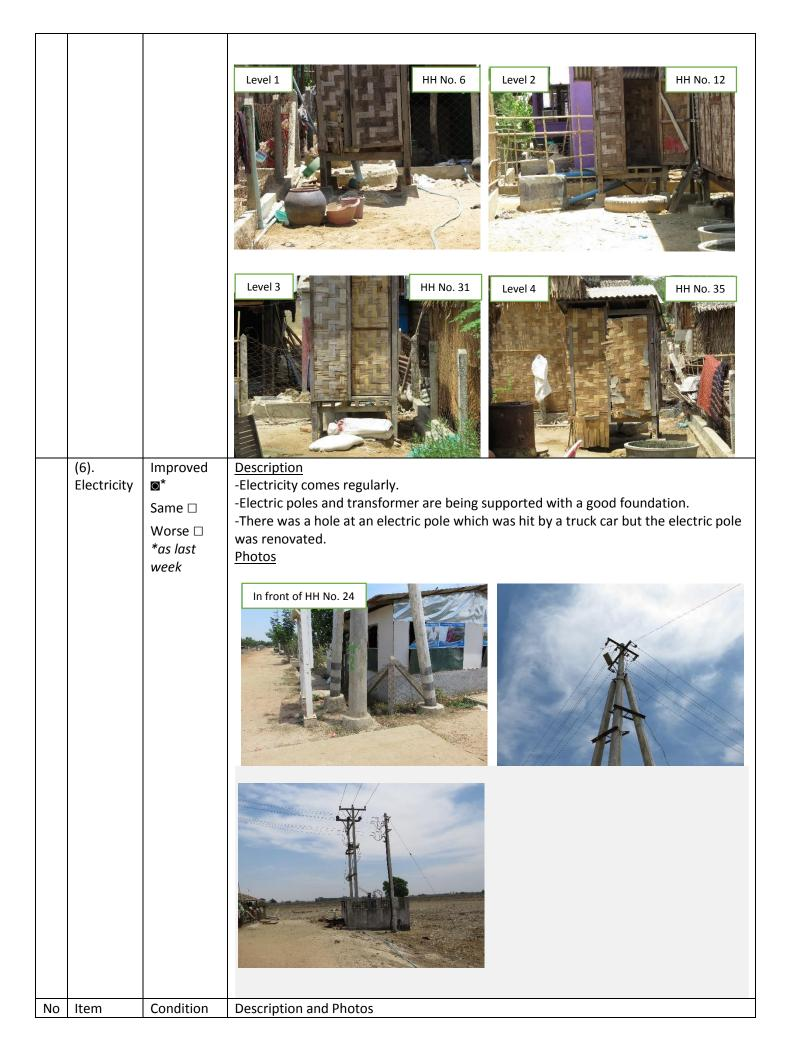
Surveyor:ZawLaDateVisited:9.5.2016TimeVisited:10:15 to11:15

Weather Condition: Sunny The last time of heavy raining: -

No	ltem	Condition	Description and Photos				
1	Condition o	of -					
	(1). Well	Improved□ Same©* Worse □ *as last week	Description & Photos: -See ANNEX.1 - Water from both of two wells is clean and can be used for drinking and living. But the amount of water in both wells is being decreased during these days. There are four tube wells in the relocation site. Among them, one of the hand pumps needs to be repaired, but people can get water from their own tube-wells, the two open-wells and the rest of two hand pumps.				
	(2). Drainage	Improved□ Same © * Worse □ *as last week	<u>Description</u> There is almost no water in the drainage canals. The stream along the drainage canal may need to be rehabilitated in coming summer period in order to improve the water-flow along the stream. <u>Photos</u>				
			<image/>				
			Near HH No. 1 Near garbage pit				

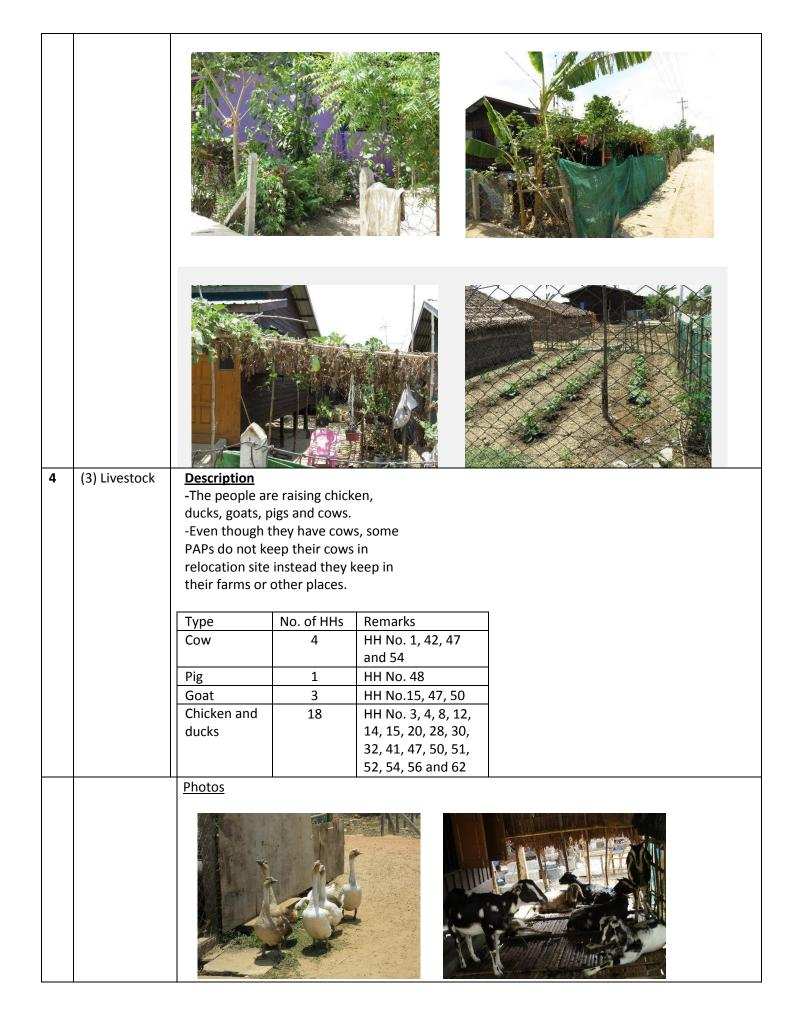
		In front of HH No. 1			
(3). Road	Improved ■* Same □ Worse □ *as last week	Description -The roads are being dry and no problem for walking. <u>Photos</u>			
		Front main road Image: training train			
		Middle road The left road of relocation site Image: Construction of the left road of relocation site Image: Construction of the left road of relocation site Image: Construction of the left road of relocation site Image: Construction of the left road of relocation site Image: Construction of the left road of relocation site Image: Construction of the left road of relocation site Image: Construction of the left road of relocation site Image: Construction of the left road of relocation site Image: Construction of the left road of relocation site Image: Construction of the left road of relocation site Image: Construction of the left road of relocation site Image: Construction of the left road of relocation site Image: Construction of the left road of relocation site Image: Construction of the left road of relocation site Image: Construction of the left road of relocation site Image: Construction of the left road of relocation site Image: Construction of the left road o			
(4). Garbage Condition	Improved□ Same © * Worse □	Description - People do not want to use garbage pit again. - They do not like people to take washing clothes and showering near the well and therefore garbage pit was demolished and water storage tank has been constructed instead of it. -Trash from all houses will be collected by garbage truck biweekly until starting of the community fund. -There is a small vegetable planting field at the backside of Third Row where there were many trashes before the vegetable plantation was started.			

			<image/> <image/>					
<u>N</u> 0	<u>ltem</u> (5). Fly	<u>Condition</u> Improved	Description -All of the fly proof toilets are used by people.					
1	proof toilet	Same □ Worse □ *as last week	Almost all of the fly proof toilets and e by wood or bamboo have been lifted up as shown in pictures below and are convenient to use. Some concrete toilets are still needed to be renovated. According to discussion with community people, they would like to repair the concrete toilets by themselves and requested for financial support. JET had already paid for it. Image: Condition Image: Condition Image: Condition Image: Condition Condition Condition Condition Condition No. of HHs Condition Image: Condition No. of HHs Cevel 1 50 50 Level 1 50 50 Level 2 17 17 Level 3 0 0 Level 4 0 0 No rollet 1 1 1					



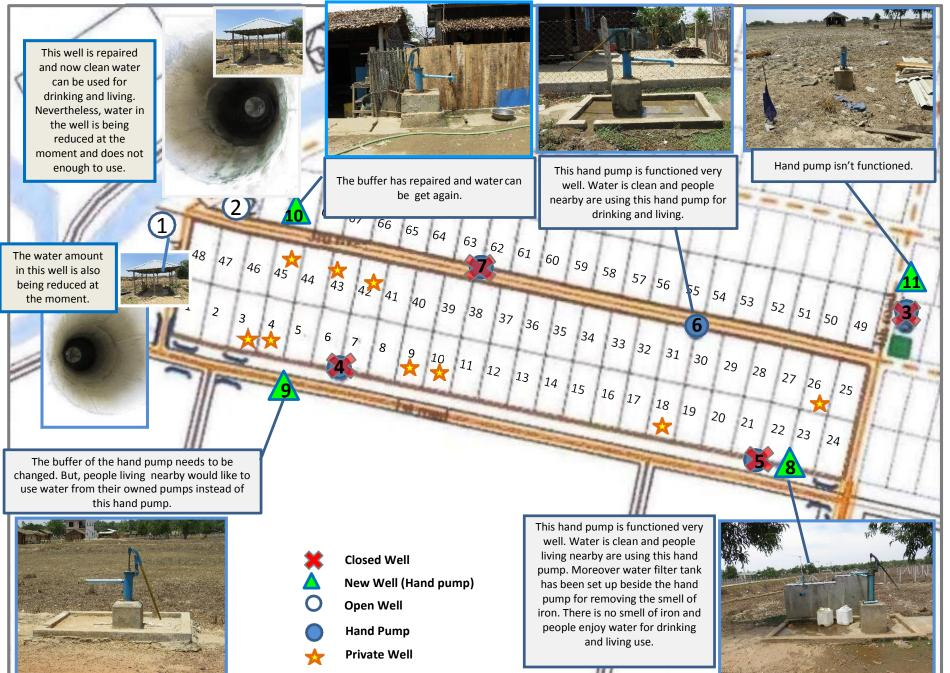
2	House Construct -ion	No. of houses not completed (2)	Description -HH No.5, the cons again.	truction for kitcher	h, toilet and water tank seems to be stopped			
3	Living	Living <u>Description</u>						
	Status of	(1) House ow	-					
	PAPs		No. of house that ar		45)			
	(Sold house,	(1)-2 No. of house that were sold (23)(2) Living condition						
	renting,		(2)-1 No. of houses where PAPs live (37)					
	etc.)	(2)-2 No. of houses where original PAPs do not live (28)						
			(2)-3 No. of houses where nobody lives (3)					
		Location Map: See ANNEX.2						
4	Other issue							
	(1). Drainag		<u>n</u>					
	condition for				1			
	rain water i their	n Conditio	No. of HHs This week	Drovious wook	-			
	compounds		condition	Previous week condition				
	compound	Level 1	63	63	-			
		Level 1	5	5				
		Level 3	0	0	1			
		Level 4	0	0	1			
		Level 1 -No mud a Level 2 -No mud a Level 3 - Some or Level 4	ion Criteria> and no standing wat and no standing wat little mud and stan nud and standing w	er in their compou ding water in their	compound			

		<u>Photos</u>				
		HH No. 47		Level 1 HH No. 45 Level 1	vel 3	
		HH No. 61		Level 4 Image: HH No. 14 Image: HH No. 14	evel 2	
4	(2) Plantation	Description -In front of the	escription In front of their compounds, the people planted shady trees, fruit trees, vegetables and floral			
		plants.				
		Туре	No. of HHs	Remarks		
		Shady tree	21	Albizzia, Indian almond, etc. HH No. 2, 3, 14, 15,16, 17, 18, 19, 20, 23, 25, 26, 27, 32, 33, 39, 41, 44, 48, 58 and 65		
		Fruit tree	27	Banana, Mango, sugarcane, coconut, citrus, etc. HH No.1, 2, 3, 4, 8, 9, 11, 17, 24, 25, 27, 29, 30, 34, 36, 37, 38, 39, 40, 41, 43, 45, 46, 47, 48, 65 and 67		
		Vegetable	11	Spices, peas, roselle, etc. HH No. 15, 23, 25, 38, 39, 40, 42,45, 58, 63 and 67		
		Floral plant	26	Many species. HH No. 2, 9, 14, 15, 17, 18, 19, 21, 26, 27, 30, 31, 32, 33, 38, 39, 40, 41, 42, 43, 47, 48, 58, 59, 62 and 65		



ANNEX.1

As of 9.5.2016



ANNEX.2

